KENOSHA COUNTY LWRM PLAN: 5-year Review October 5, 2021

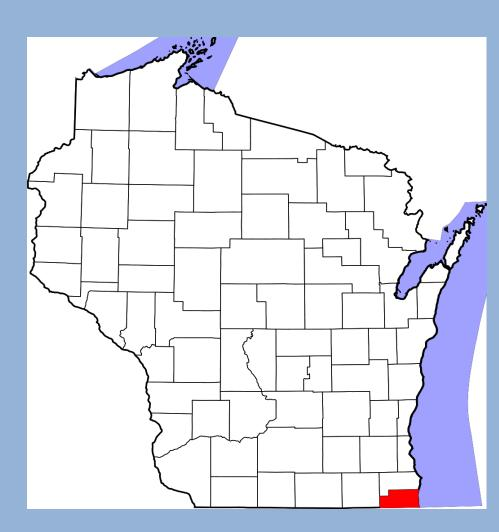
Daniel Gaschke, LWCC Chair Mark Jenks, County Conservationist

Kenosha County Division of Planning & Development



Kenosha County Fast Facts:

- Population = 169,151 (8th in WI)
- Towns = 5 (Brighton, Paris, Randall, Somers, Wheatland)
- Villages = 7 (Bristol, Genoa City, Paddock Lake, Pleasant Prairie, Salem Lakes, Somers, Twin Lakes)
- City = 1 (Kenosha County Seat, 4th largest in WI)
- Approximately 272 sq. miles of land area (4th smallest in WI)
- Since 2000, population growth has been in excess of 12%

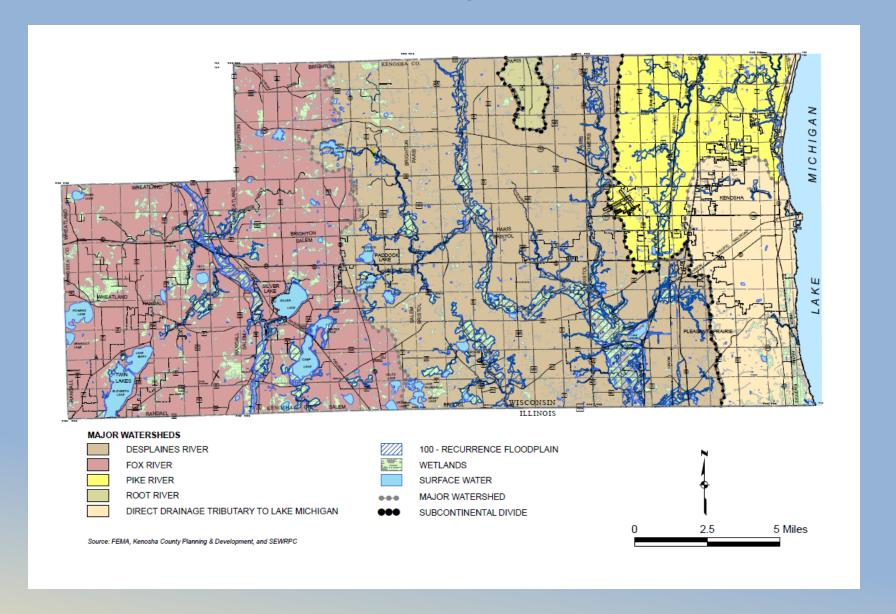


Kenosha County Agriculture

- Contributes nearly \$352 million in economic activity annually
- Employs over 3,500 people
- Includes dairy farms, large scale grain operations, small fruit and vegetable farms, nursery and greenhouse production, and equine facilities (#4 in state)



Kenosha County Watersheds





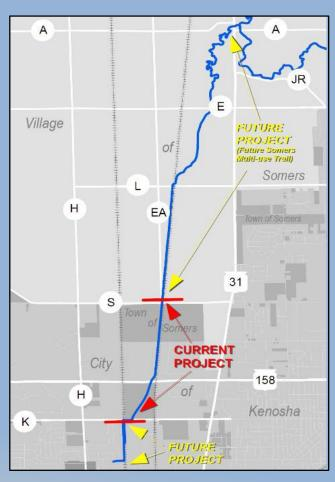
Pike River South Branch Project

Project Partners

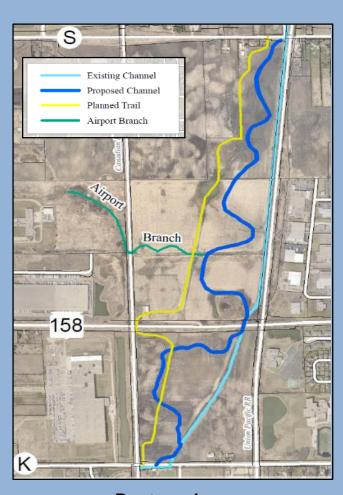









South Branch



Project Area

Current State









Timeline

- 2020 Feasibility Study
- 2021 Concept Design, Budgeting
- 2022 Land Acquisition, Design Development, Grant Writing
- 2023 Land Acquisition, Construction Documents, Bidding
- 2024 Construction Begins
- 2025 Construction Ends

