

Producer-Led Watershed Protection Grant Program

SOIL AND WATER CONSERVATION 2019 BENEFITS REPORT

Buffalo- Trempealeau Farmer Network



TABLE OF CONTENTS

Buffalo- Trempealeau Farmer Network Summary	1
Soil and Water Quality Modeling	2
Model Inputs	3
Results: Grain Operations	5
Grain Rotations Explained	6
Modeled Effects of Grain Rotations on Soil Erosion	7
Modeled Effects of Grain Rotations on Phosphorus Loss	8
Results: Dairy Operations	10
Dairy Rotations Explained	11
Modeled Effects of Dairy Rotations on Soil Erosion	12
Modeled Effects of Dairy Rotations on Phosphorus Loss	14
Soil Conditioning Index	15
Soil Conditioning Index Comparison: Dairy and Grain	16
Conservation Dashboard	17
Potential Sediment and Nutrient Reductions	18
Potential Sediment and Nutrient Reductions: Grain	19
Potential Sediment and Nutrient Reductions: Dairy	20
Future Work	21

The Buffalo-Trempealeau Farmer

Network was created in early 2016 to encourage farmers to evaluate their farms for opportunities to reduce nutrient loss and increase long term sustainability. Group members explore nutrient application rates, timing and methods, and alternative practices and farming systems.

For example, farmers in this group have been experimenting with interseeding cover crops into soybeans. More recently, the group has partnered with conservation organization Pheasants Forever to work together on projects that link precision agriculture technology with conservation practices as a way to improve profitability on a per acre basis



SOIL & WATER QUALITY MODELING

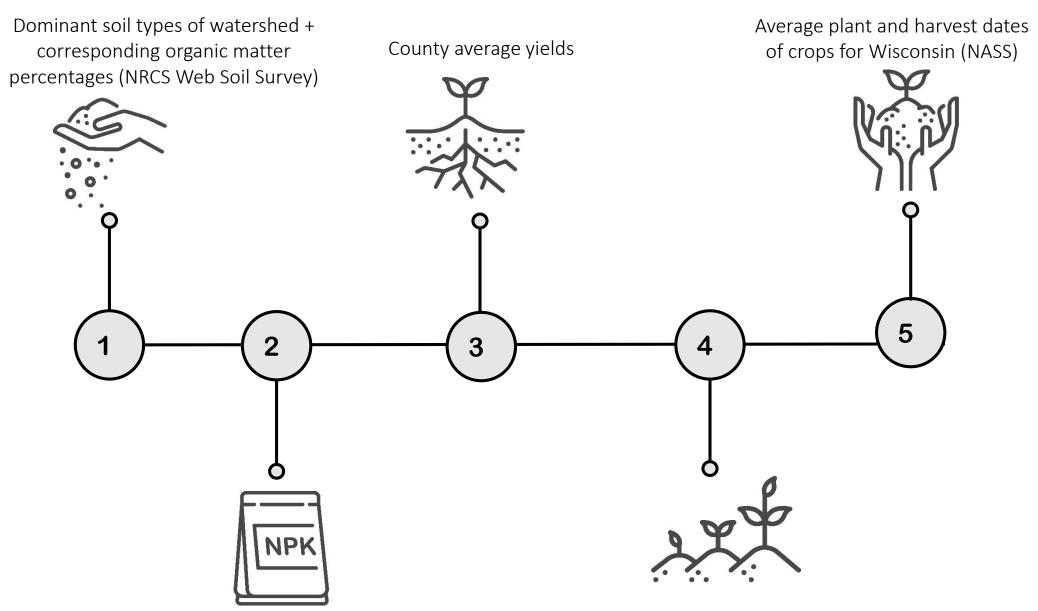
Farmer-led groups are demonstrating and promoting conservation practices and rotations that can help reduce soil erosion and improve soil quality.

Reducing the amount of soil lost from farm fields and improving the ability of soils to function is connected to water quality. The degree of benefits that we see from each of these farmer-led groups' conservation projects is dependent upon the unique climate conditions, soil types, and farming practices used in the particular watersheds where they farm.

- → Using SnapPlus nutrient management planning software, potential soil quality benefits were estimated for solely cropland practices implement by the Horse Creek Council.
- $\rightarrow\,$ These practices include primarily cover crops and reduced tillage.
- → Crop rotations with varying levels of conservation integration were modeled to estimate the potential phosphorus and sediment reductions, and soil organic matter building potential that can occur from adopting different practices.
- → Rotations were selected that best reflect the practices used by farmers in this watershed area,
- → These estimations do not consider other conservation practices that may be present in a field such as a grassed waterway, water and sediment control basin, or buffers.



ESTIMATING SOIL & WATER QUALITY BENEFITS | Model Inputs



The lower quartile, median and upper quartile soil test P levels for the appropriate county as provided by DATCP soil laboratory results summaries. Farm operation type representative of watershed and conservation crop rotation scenarios




GENERALLY SPEAKING...

- + Greater risk of soil loss in conventional grain and dairy systems compared to those incorporating no-till and cover crops.
- + Greater risk of phosphorus loss from fields in conventional rotations, especially in continuous corn silage systems.
- + Higher Soil Conditioning Index (soil building potential, in simple terms) in Intermediate and Conservation Rotations
- + Conservation practices can minimize variability in soil loss across slopes on farm fields

Let's break it down ->

Modeling Results: GRAIN OPERATIONS



CROP ROTATIONS: Grain

The majority of farm operations in this watershed project area are either dairy or cash grain operations. For each operation type, crop rotations for three different levels of conservation were identified for the purpose of modeling soil and water conservation benefits:

Conventional Rotation

Corn grain (3 yrs)- Soybeans (1 yr) Fall chisel, spring disk & field cultivation; No cover crops

Intermediate Rotation

Corn grain (3 yrs)- Soybeans (1 yr) Fall vertical tillage; No cover crop

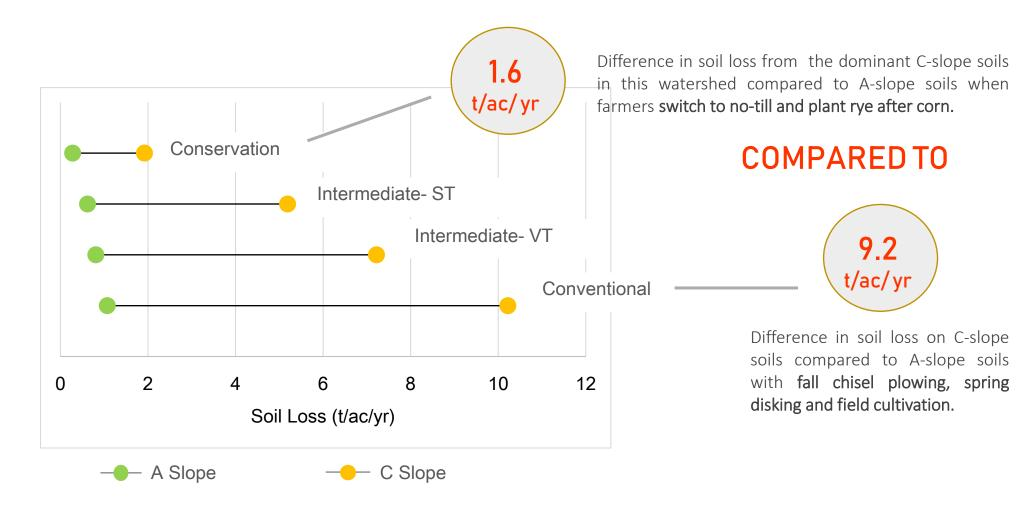
Conservation Rotation

Corn grain (3 yrs)- Soybeans (1 yr) No-till; Rye cover crop after corn



Less variability in soil loss across fields with different slopes when using conservation practices-

Less variability = Greater resilience to extreme rainfall events.

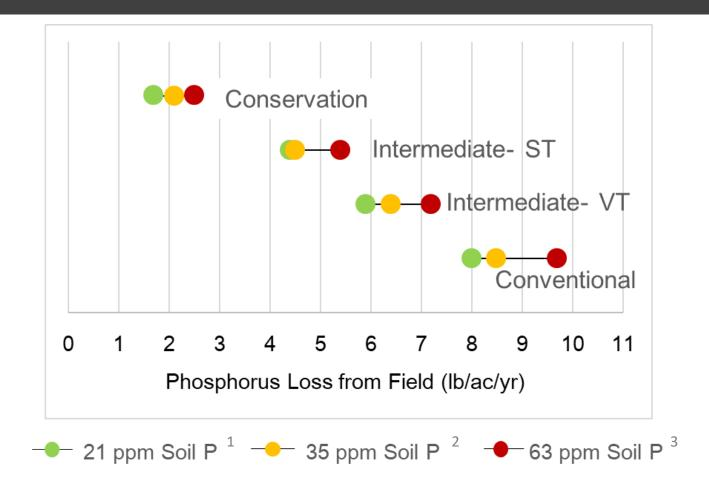


Soil Loss in this publication refers to the amount of soil lost from a field in t/ac/year over a set rotation as calculated by RUSLE2¹. This value takes into account factors including field slope, soil type, climate, and ground cover.

A slope' refers to the soil types in the this watershed with slope of 0-2%

C slope' refers to the soil types in this watershed with slope of 6-12%

Cover crops and no-till help reduce the amount of phosphorus being lost from farm fields.



The Wisconsin Phosphorus Index (PI) estimates the average annual runoff P from a farm field based on: manure application rate and timing, P fertilizer additions, soil test P, crop rotation and field operations.

1 Lower quartile of the Trempealeau County soil test P soil data summary

- 2 Median of the Trempealeau County soil test P soil data summary
- 3 Upper quartile of the Trempealeau County soil test P soil data summary

Reducing P losses in Corn-Soybean Rotations...

2.5 lb/ac/yr

At a soil test level of 63 ppm P, planting the corn crop **using a vertical tillage implement**

instead of relying on conventional tillage to prep soil for planting may reduce phosphorus loss by 2.5lb/ac/yr.

4.7 lb/ac/yr Planting corn and soybean crops using no-till and **planting a rye cover crop after corn** can reduce P losses by another 4.7 lb/ac/yr.



Modeling Results: DAIRY OPERATIONS



CROP ROTATIONS: Dairy

Conventional Rotation¹

Continuous corn silage Fall chisel, disk, field cultivation 15,000 gallons/acre manure application incorporated with tillage; No cover crop

Intermediate Rotation²

Corn silage (2 yrs)- Alfalfa Hay (3 years) Fall vertical tillage 15,000 gallons/acre manure application, Low disturbance manure injection in spring Rye cover crop after corn silage years

Conservation Rotation³

Corn silage (2 yrs)- Alfalfa Hay (3 years) No-till

15,000 gallons/acre manure application, Low disturbance manure injection in spring Rye cover crop after corn silage years

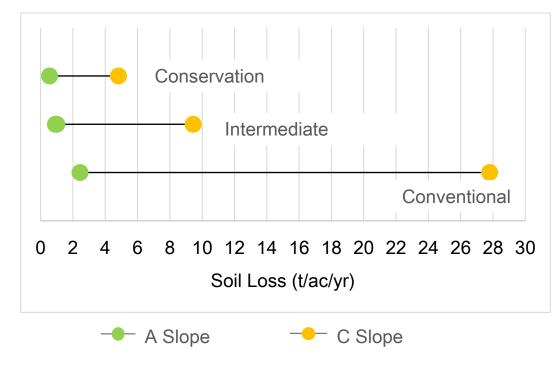
1. Conventional rotations are characterized by management that has been generally practiced and accepted in an area in recent decades, with no to low levels of conservation practice integration.

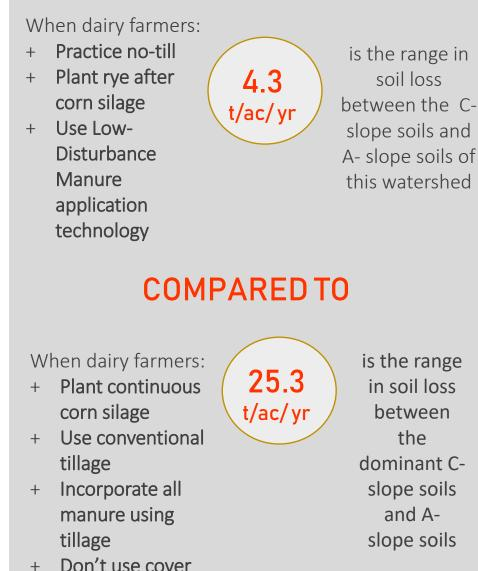
 Intermediate rotations represent the integration of 1-2 conservation practices that result in either less disturbance or greater residue or living ground cover.
Conservation rotations are characterized by integrating cash crops, cover crop and other management practices that afford low or minimal soil disturbance and

increase residue or living ground cover throughout the length of the rotation.



Less variability in soil erosion across fields with different slopes when using conservation practices in Dairy Operations.





crops

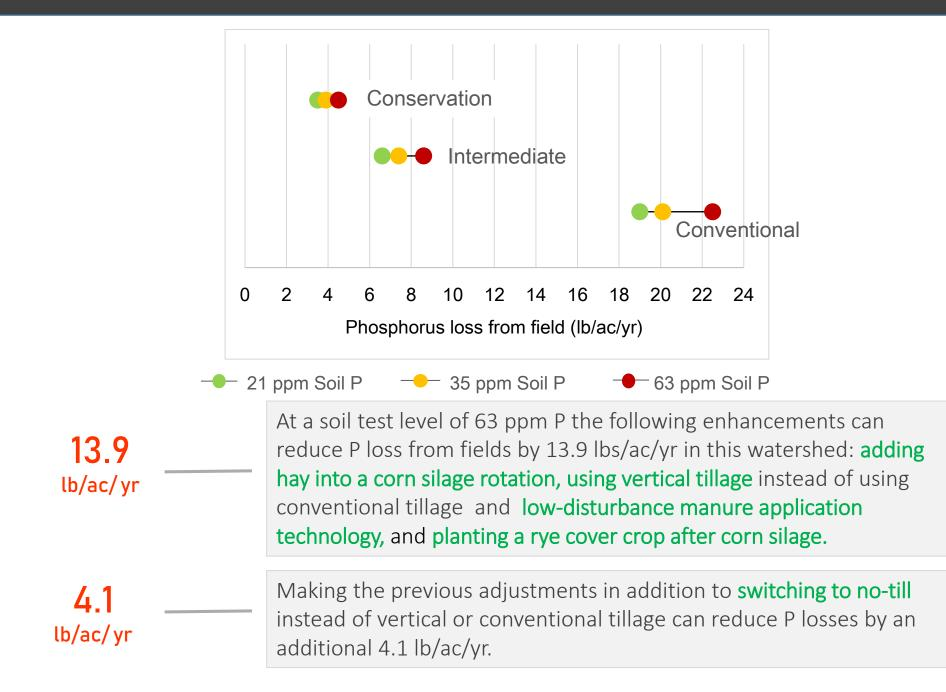
Higher risk of phosphorus loss from fields in dairy rotations using conventional tillage, no cover crops

On dairy operations, manure is an important part of the system. Some fields may receive more frequent or higher volume manure applications than others on a regular basis, leading to a variability in soil test P levels across the farm.

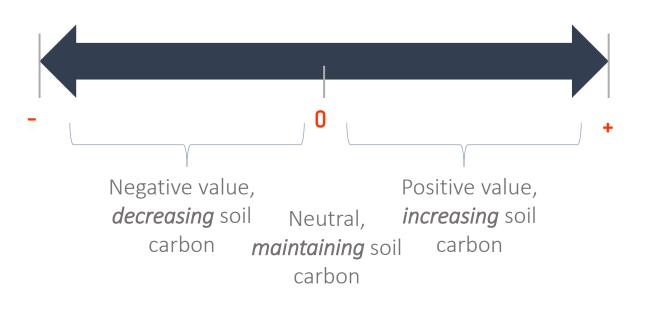
Conservation practices can not only **lower risk of P losses** from the field, but also **reduce the** *variability* **in phosphorus losses** across fields with different soil phosphorus concentrations.



Conservation Dairy Rotations: Lower phosphorus loss from fields with lower soil test P levels and increased conservation practices in rotation.



A higher Soil Conditioning Index means farming practices are encouraging the building of soil organic matter

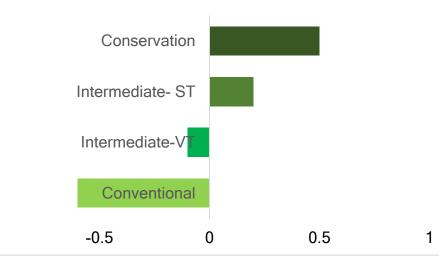


The SCI predicts whether field soil is **gaining or losing carbon**. Values indicate direction of soil carbon building based off management practices like tillage. It does not reflect the actual quantity of carbon stored in the soil and **a value near zero doesn't necessarily indicate good management** if soil carbon levels have already degraded and they are being maintained at a low level.

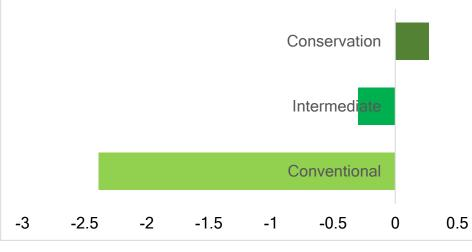


-1

Soil Conditioning Index: Grain System



Soil Conditioning Index: Dairy System



+ Reducing tillage,

- + Increasing surface residues left on the field
- + Integrating cover crops into a rotation

will often raise the SCI

BUFFALO-TREMPEALEAU FARMER NETWORK

Conservation Dashboard

NEW acres managed using no-till throughout the watershed project area

3,000 acres

400

acres

Of cover crops planted facilitated through the Network's education and outreach efforts

46 acres

Pollinator habitat planted on farms.



NEW acres included under a nutrient management plan



BUFFALO TREMPEALEAU FARMER NETWORK

Potential Sediment + Nutrient Reductions

Conservation efforts can reduce sediment and phosphorus from reaching waterways.

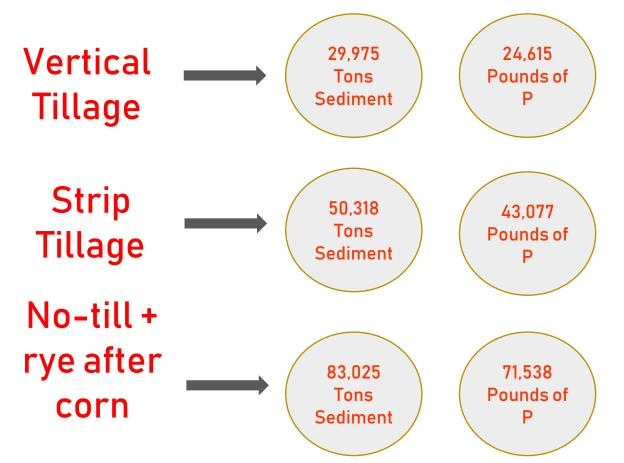
If we apply the reductions we've modeled for the different scenarios on the approximately 10,000 acres of cropland covered by the participating farmers in the project area, we can get an idea of potential impacts to water quality.



BUFFALO TREMPEALEAU FARMER NETWORK

Potential Sediment + Nutrient Reductions

10,000 acres of farmland managed under a cash grain system could experience the following reductions* when switching from Conventional Tillage to:



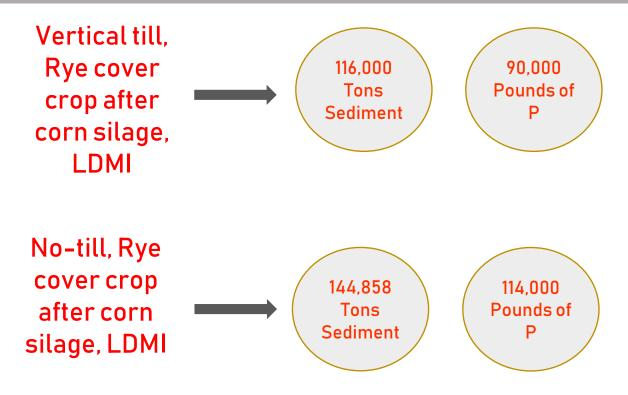
*Estimates based on numbers averaged across rotation years, all dominant soil types in watershed, slope classes and soil test P values. Actual reductions will vary based on practice particulars and placement on landscape



BUFFALO-TREMPEALEAU FARMER NETWORK

Potential Sediment + Nutrient Reductions

10,000 acres of farmland managed under a dairy system could experience the following reductions* when switching from Continuous corn silage and regularly chisel plowing and disking fields:



*Estimates based on numbers averaged across rotation years, all dominant soil types in watershed, slope classes A & C and all soil test P values. Actual reductions will vary based on practice particulars and placement on landscape



Looking ahead, the Buffalo-Trempealeau Farmer Network continues to

Network continues to connect with other farmers in their community through outreach, education, and demonstration field days.

They continue to trial cover crop establishment techniques and working with precision agriculture and conservation concepts.

If you have questions regarding this report, contact Dana Christel, Conservation Specialist:

> Dana.Christel@Wisconsin.Gov (608) 640- 7270

