DATE: September 19, 2019

TO: Board of Agriculture, Trade and Consumer Protection

FROM: Farmland Preservation Program

SUBJECT: Report on AEAs recommended for designation in 2019

The Agricultural Enterprise Area evaluation team met on July 18, 2019 to review three AEA petitions received during this petition cycle. The team recommend the designation of the South Fork AEA, Clark County, Bear Creek AEA, Sauk County and Castle Rock AEA, Grant County.

Table 1: *AEAs recommended for designation* 

AEA Name	Approximate number	Number of petitioners	AEA Location
	of acres		County and <i>Town</i> (s)
South Fork	20,417.88	27	Clark County,
South Fork	20,417.00	21	Mead and Reseburg
Bear Creek	30,691	7	Sauk County,
Dear Creek	30,091	1	Bear Creek
Castle Rock	23,040	7	Grant County,
Castle Rock	25,040	1	Castle Rock

# Summary of AEAs statewide

Designation of the recommended AEAs is completed by departmental order, with notification of the order posted in the state newspaper. Following notification, the designation takes effect on January 1, 2020. After designation of the three successful petitions there will be 40 AEAs in the state totaling 1,388,667 acres. The AEAs are located in portions of 27 counties, 112 towns and the Bad River Reservation (See Attachment B).

Attachment A: Summary of the 2019 AEAs recommended for designation

Attachment B: Map of designated and recommended AEAs

# Attachment A: Summary of the 2018 AEAs recommended for designation

#### **South Fork AEA**

#### Overview

- Clark County, Towns of Mead and Reseburg
- 20,417.88 acres
- 27 petitioners
- Dairy, grain (soybeans and corn), corn silage, hay (alfalfa)

#### Goals

- Assess resource quality and quantity, implement methods to increase function and usability in the economy and environment
- Provide technical assistance to farmers to meet soil and water conservation standards
- Implement strategies to minimize rural residential development
- Maintain natural resources for recreational and agricultural use
- Create the largest contiguous block of working lands as is possible
- Retain and enhance existing agricultural-based businesses by reinvesting in the agricultural economy

# **Items of Note**

• 3<sup>rd</sup> AEA in Clark County, first AEA to extend eligibility to participate in farmland preservation in the western, broadly unzoned, portion of the county

## **Beak Creek AEA**

# **Overview**

- Sauk County, Town of Bear Creek
- 30,691 acres
- 7 petitioners
- Corn silage, grain (corn), hay (alfalfa), dairy, rotational grazing

## Goals

- Preserve and maintain existing land uses, provide for future land uses that will promote balance among property values, environmental protection and economic opportunity
- Grow and promote locally grown produce through direct marketing or through sales to local co-ops
- Grow the mindset of regenerative farming practices
- Educate landowners on the importance of fair rental prices to producers who follow conservation practices

#### **Items of Note**

• 2<sup>nd</sup> AEA in Sauk County, petition demonstrated distinct conservation emphasis

#### Castle Rock AEA

## Overview

- Grant County, Town of Castle Rock
- 23,040 acres
- 7 petitioners
- Dairy, beef, grain (corn, soybeans), hay (alfalfa)

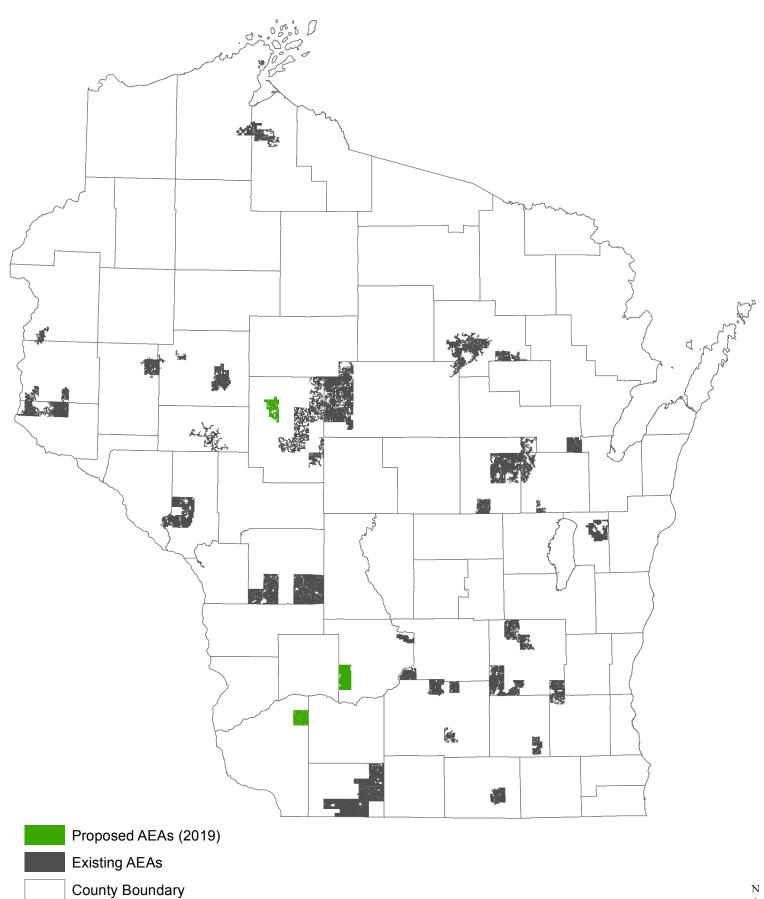
## Goals

- Allow current farmland preservation agreement holders to continue to participate in the farmland preservation program, encourage new participation in the area
- Protect the 6 class I and class II trout streams in the Blue River Watershed
- Protect the Snow Bottom State Natural Area
- Encourage sustained agricultural practices, promote upland best management practices

# **Items of Note**

• 1<sup>st</sup> AEA in Grant County, 1<sup>st</sup> unzoned township in the county to participate in the farmland preservation program (outside of planning)

# **Attachment B. Proposed Agricultural Enterprise Areas 2019**

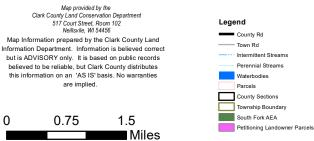




# **South Fork** Agricultural Enterprise Area of Town of Mead & Reseburg Clark County N М Kington Rd 16 Bachelors Ave Capital Rd MM

1:76,389 Map Scale

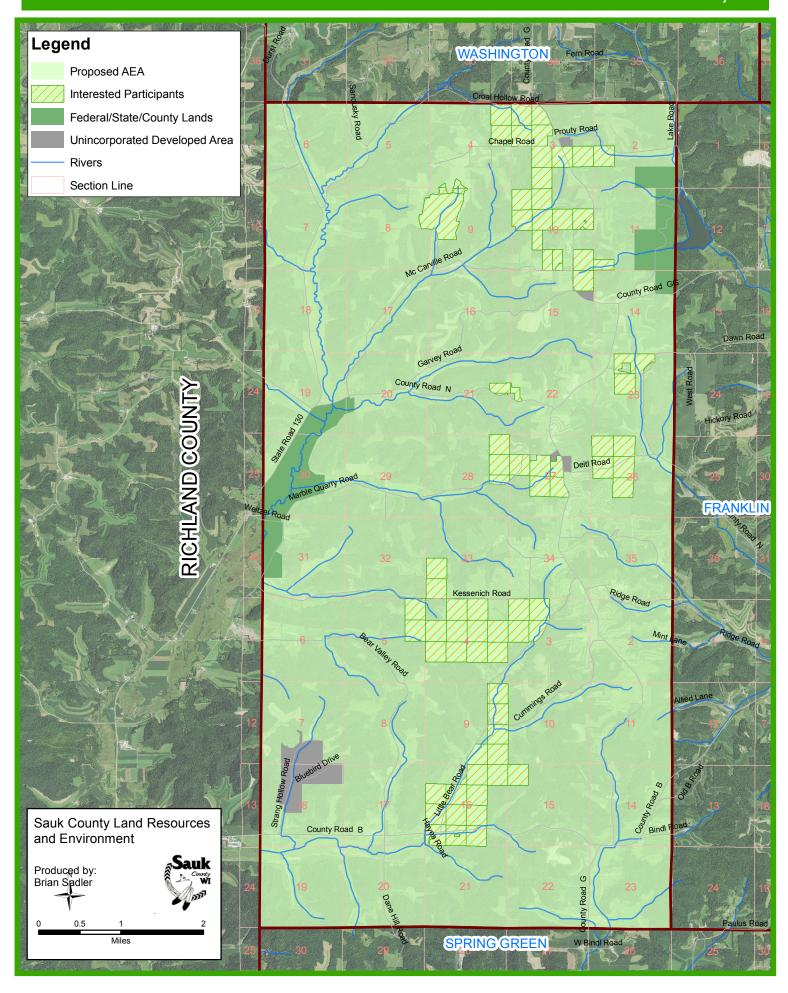




# Leffel Loyal

Clark County

# **BEAR CREEK AGRICULTURAL ENTERPRISE AREA - TOTAL ACRES 30,691**



Town of Castle Rock: Agricultural Enterprise Area Grant County, WI WATTERSTOWN MUSCODA PULASKI 2 Legend HICKORY GROVE HIGHLAND CARTIFICAL Eligibility Yes No US Highway State Highway County Highway Municipal Boundaries -9 PLSS Sections River or Stream AT FENNIMORE WNGVILLE