



- County population: 7,289
- 159,000 acres
- 63,000 acres of cropland
- 28,660 acres of corn
- 14,300 acres of soybeans
- 7,600 acres of alfalfa/hay/forage
- 8,650 milk cows on 54 farms





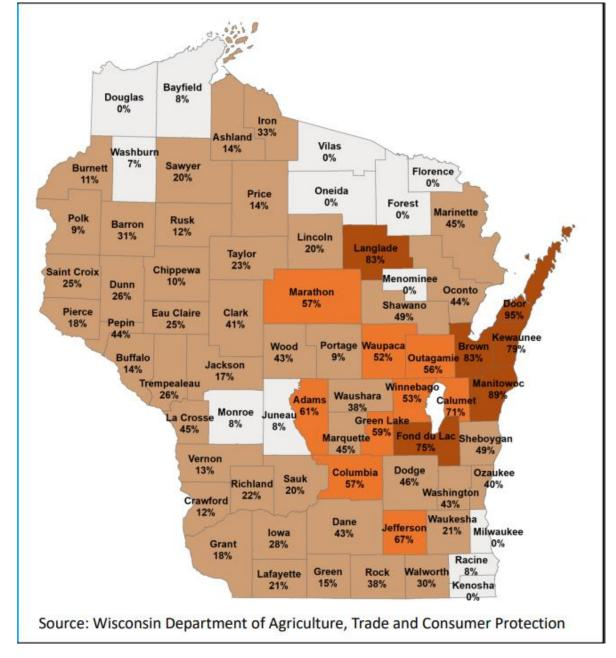
Nutrient Management Planning & Activities

44% cropland covered by NMP

Nitrogen Use Efficiency Project

N-fixing / N-efficient Corn Trials

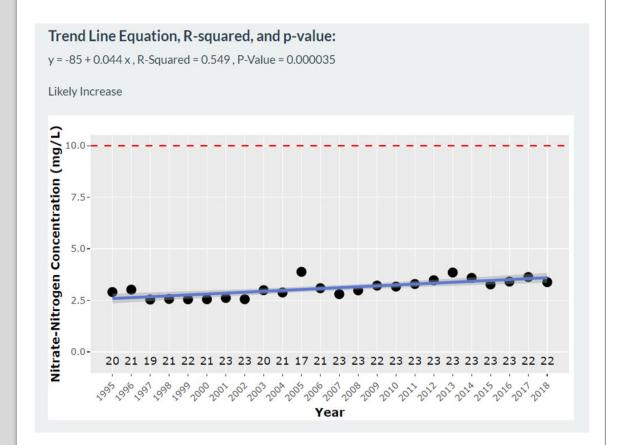


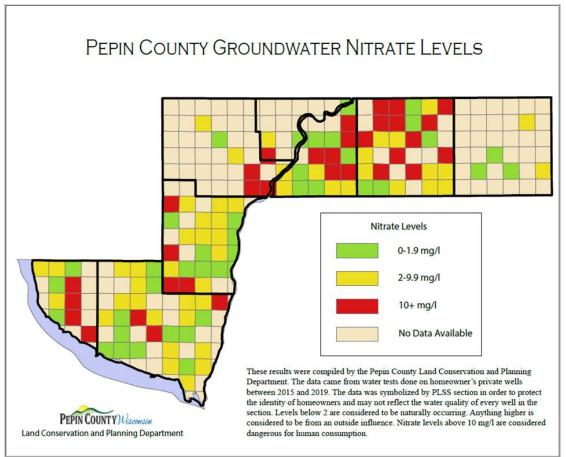


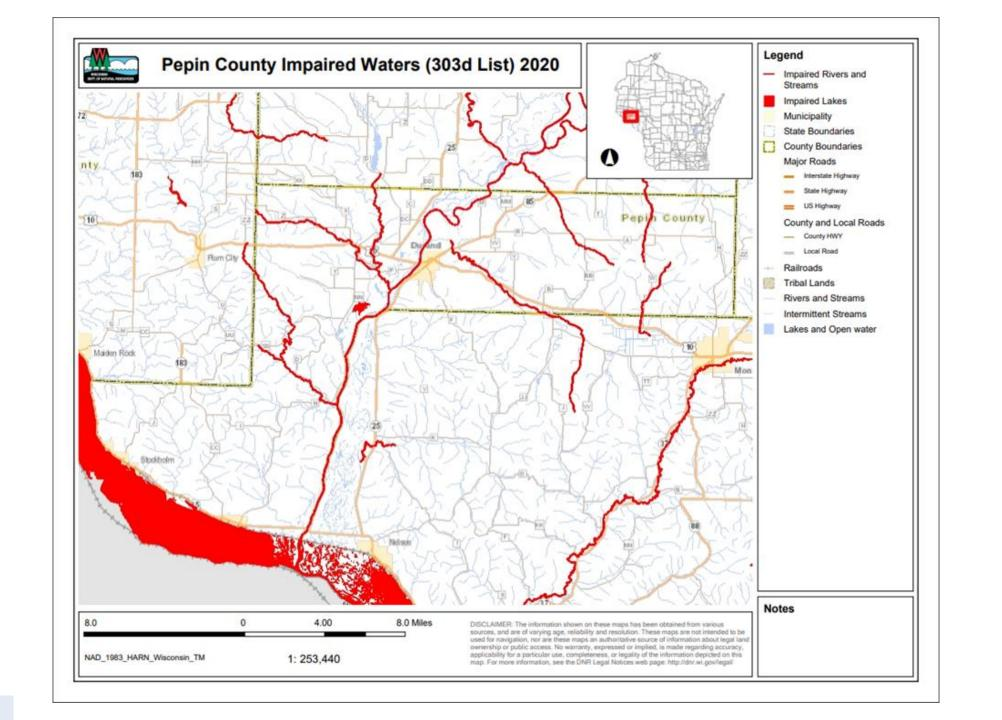












LWRM Plan 2021 – 2030 Goals



To protect and enhance the quality and quantity of our water resources



To preserve and maintain our valuable soil resources



To promote a positive conservation ethic

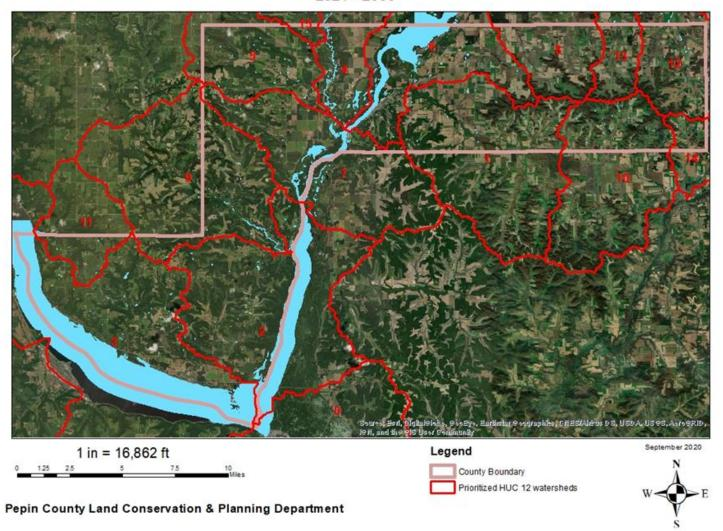


To protect and enhance diverse wildlife habitat



To mitigate, reverse and respond to changes in our climate

Pepin County Prioritized Watersheds - LWRM Implementation 2021 - 2030



HUC12 Code	HUC12 Name	HUC12 Rank
70500051201	Bear Creek	1
70500051205	Little Plum Creek-Chippewa River	2
70400010705	Lake Pepin	3
70500051008	Lake Eau Galle-Eau Galle River	4
70500051007	Arkansaw Creek	5
70500051202	City of Durand-Chippewa River	6
70500051203	Spring Creek-Chippewa River	7
70500050906	Duscham Creek-Chippewa River	8
70500051102	Porcupine Creek-Plum Creek	9
70400030107	Harvey Creek	10
70400010702	Pine Creek	11
70500050901	Rock Creek	12
70500050903	Cranberry Creek	13
70400030106	Peeso Creek	14
70500051006	Missouri Creek	15



farmers 4 health













Thank you!

