

Land & Water Resource Management Plan 2022-2031
August 3rd, 2021
Brian Haase, Waupaca County Conservationist
DuWayne Federwitz, LWCC Chairman
Dan McFarlane, GIS/Engineering Technician





Waupaca County

2021 Population = 50,847

28th Most Populated County

761 Sq. Miles (487,040 Acres)

5 Cities, 6 Villages (Waupaca 6,047, New London 6,994)

2/3 Population Rural

Economy:

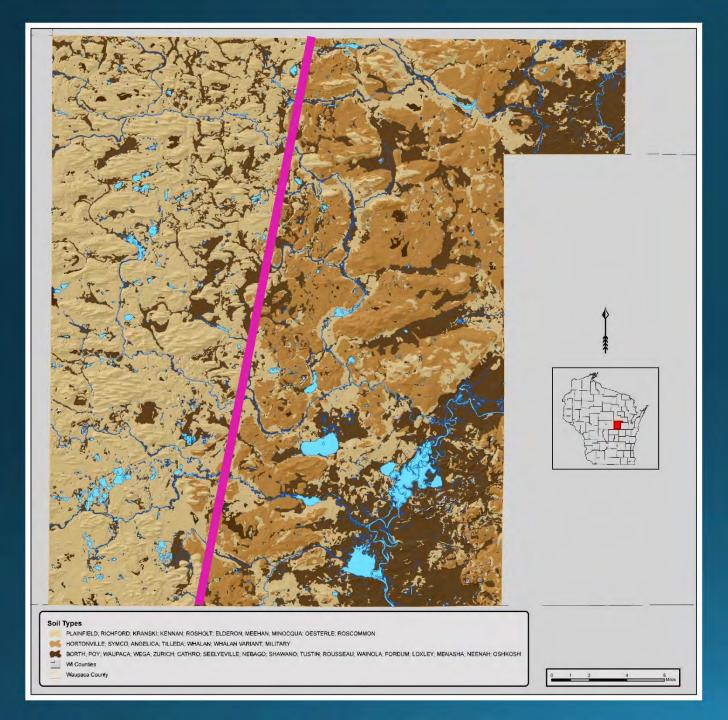
1 – Industry

2 – Agriculture

3 – Tourism







Resources & Land Use

Watershed = 100% Wolf River Basin 275 Lakes (145 Named) = 7,420 Acres Largest is White Lake (1,064 Ac) 79 Rivers & Streams = 335 Miles (1,732 Ac) Largest is Wolf River (41% of River Area) 35 Trout Streams = 155 Miles

Agricultural Acres = 201,603 Forested Acres = 170,000

Soils Types:

Western ~35% = Sandy Moraine Outwash Eastern ~65% = Clay Loam Glacial Lake

Farms:

1,031 Total125 Dairy>250 Beef & Other Livestock







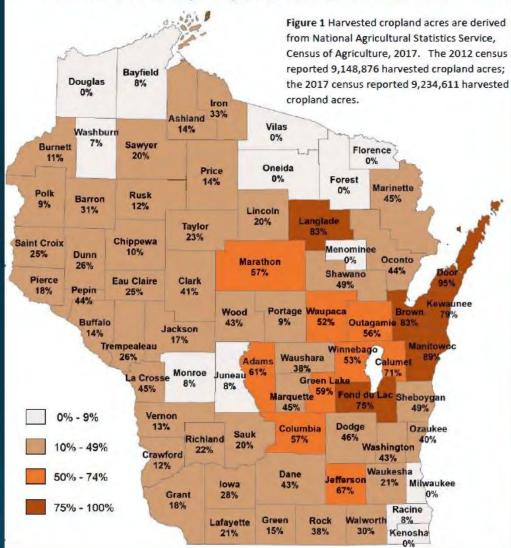
PROJECTS







Percent of County Cropland with 2019 NM Plans



Nutrient Management Planning

2011 - 37,535 ac

2012 - 40,890 ac

2013 - 42,819 ac

2014 - 40,363 ac

2015 - 49,325 ac

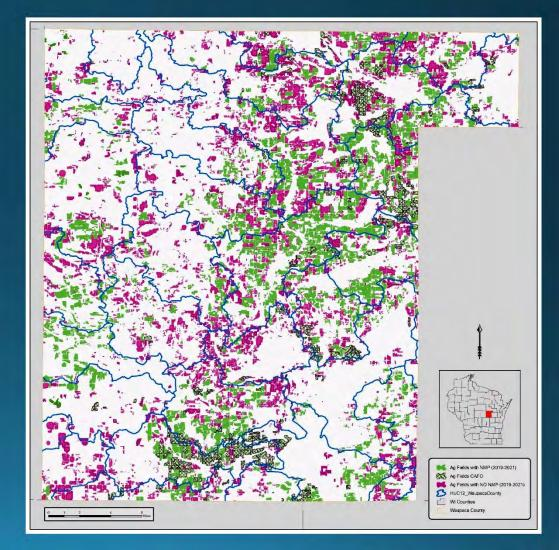
2016 - 57,924 ac

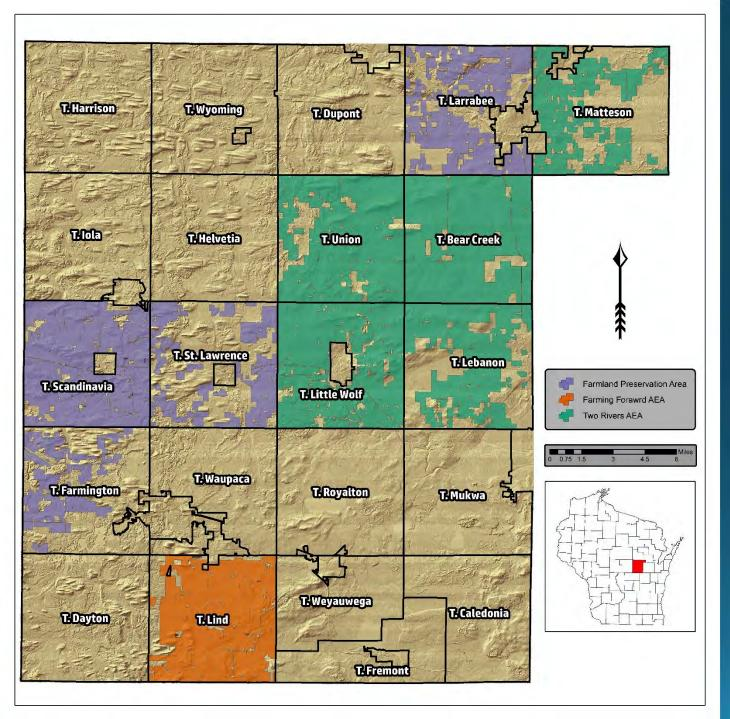
2017 - 67,109 ac

2018 - 71,895 ac

2019 - 84,279 ac

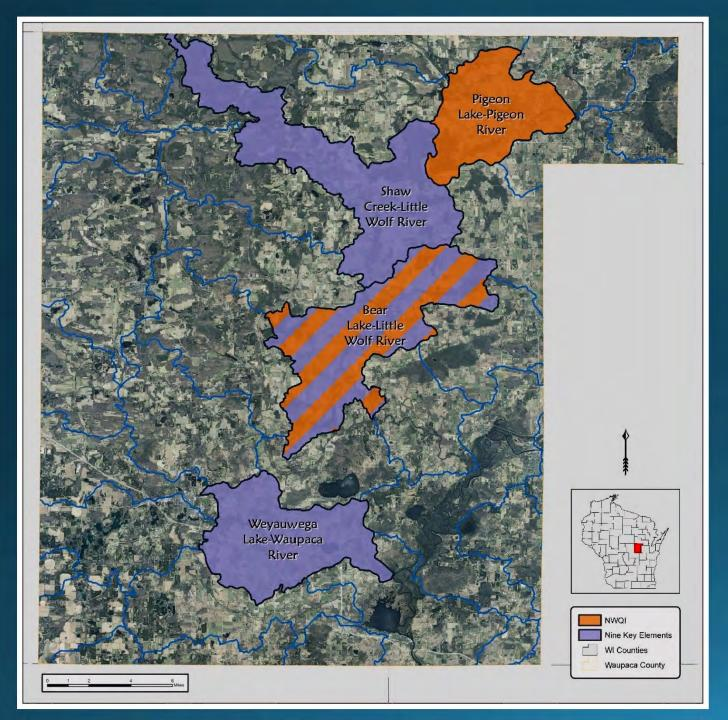
2020 - 93,163 ac





Farmland Preservation Program

- > Original Plan 1981-2009
 - ✓ 1990's over 240 Agreements
 - **✓ 2012 80 Agreements**
 - ✓ 2022 6 Agreements Left
- 2015 New Plan w/ Certified Zoning (8 Towns)
- > 2017 Farming Forward AEA Designated
 - √ 19,262 Acres
 - ✓ 1 Township
- > 2018 Three Rivers AEA Designated
 - ✓ 111,186 Acres
 - √ 5 Waupaca & 2 Outagamie Townships
- 2019 Parts of 2 more Townships Certified FP
- 2020 Totals 40,433 Acres w/ COC7,157 Acres AEA Agreements



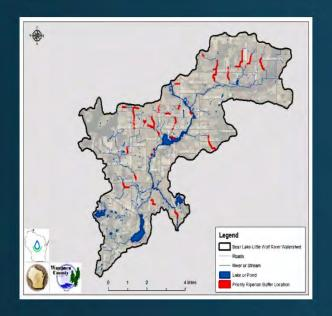
WATERSHED PLANNING

NRCS - National Water Quality Initiative

2013-2017 – Pigeon Lake Watershed
 303D List
 \$1.15 Million NRCS NWQI BMP funding

9 Key Element Plans – TMDL Goals

- 2018-Bear Lake Lower Little Wolf R. Watershed NRCS funded planning process, \$48,000 NRCS NWQI Funding available for BMP's \$973,000 (2020-2022) DNR TRM Grant for BMP's
- 2019- Weyauwega Lake Watershed
 DNR River Grant funded planning, \$10,000
 \$600,000 (2021-2023) DNR TRM Grant for BMP's
- 2020-Shaw Creek Lower Little Wolf R. Watershed DNR/EPA Planning Grant funded, \$18,000 \$600,000 (2022-2024) DNR TRM Grant for BMP's



HARVESTABLE BUFFER PILOT PROJECT

- > 2020 DATCP \$50,000 Pilot Project Award DNR TRM Watersheds \$500/Ac
- > 2021 \$30,000 Supplemental SEG Allocation
- > 2022 \$42,500 Supplemental SEG Application
- Buffers
 - Waupaca Rate = \$125/Ac/Year
 - 35'-150' Width
 - 10 Year Agreement
 - Min 50% Grass, NRCS 393 Standard
 - Harvest May 20 Sept 15
- > 2020 Results 68.3 Acres (3 Farms)









FINANCIAL FORECAST

Waupaca County LWCD 2021 – 6 FTE, 1 Contracted FTE

"ADEQUATE FUNDING IS ESSENTIAL FOR SUCCESSFUL PLAN IMPLEMENTATION"
--Paul Sebo, Washington County

Cost Share Funding

Staff Funding By Source

Funding Source	2019	2020	2021
DATCP	\$128,012	\$134,962	\$137,436
County	\$322,938	\$304,938	\$305,819
DNR Grants	\$0	\$16,353	\$84,502
NRCS Agreement	\$80,000	\$80,000	\$80,000
Total	\$532,969	\$538,273	\$609,778

Funding Source	2019	2020	2021
DATCP SEG (NMP)	\$96,875	\$78,260	\$95,000
DATCP Bond	\$90,858	\$66,099	\$59,250
DNR TRM	\$0	\$148,153	\$328,299
DNR NOD	\$169,610	\$0	\$130,340
DNR MDV	\$0	\$6,143	\$6,312
DNR Healthy Lakes	\$2,491	\$0	\$3,000
County Rain Gardens	\$1,200	\$600	\$1,800
Total (w/o NRCS)	\$361,034	\$299,255	\$624,001
NRCS EQIP	\$1,331,325	\$259,197	\$300,000
NRCS Demo Farm	\$24,850	\$42,732	\$60,932
Total (with NRCS)	\$1,717,209	\$601,184	\$984,933







QUESTIONS?









