

BMP Implementation Tracking System (BITS) Update

Eric Hettler
Wisconsin Department of Natural Resources
August 4, 2020







Programs/Modules

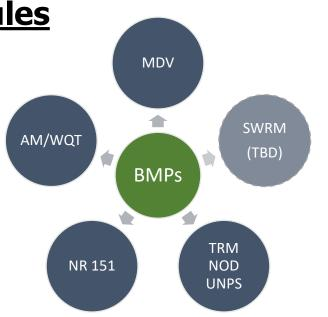
MDV

TRM/NOD/UNPS

NR 151

AM/WQT

SWRM (DATCP)



WDNR Uses

319/EPA Reporting

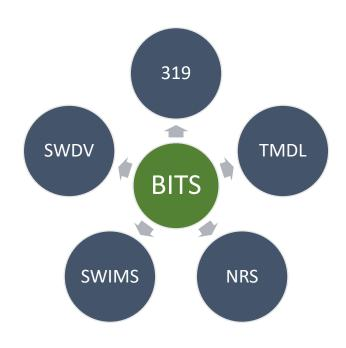
TMDL support

Nutrient Reduction

Strategy

SWIMS

SWDV







Ease and Efficiency

Create web-based portal for external entities

Spatial Data Upload

Support submission of Spatial Data

Transparency

Provide information about use of funds

Progress Tracking

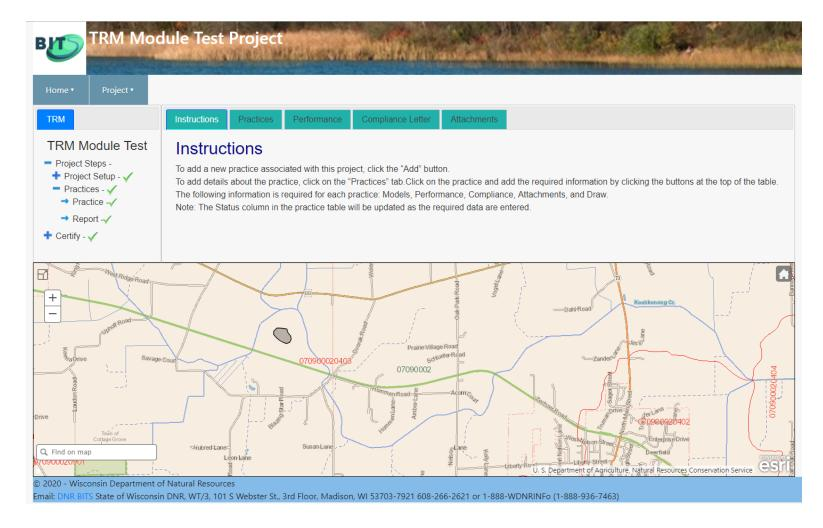
Allow demonstration and tracking toward BMP implementation and water quality goals

Steering

Steer water quality monitoring efforts



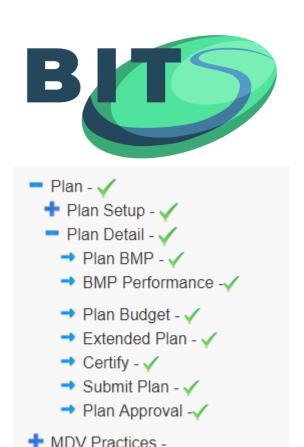




https://dnrx.wisconsin.gov/BMPTracker







Status: Completed and being used by external users

Benefits for External Entities:

Replacement of paper forms.

Incorporation of spatial data.

Simplified and efficient reporting.

Benefits for DNR:

Efficient mechanism for complying with statutes.

Easy tracking of implemented practices and corresponding phosphorus reduction estimates.

WDNR Grant Modules



Wisconsin Department of Natural Resources Bureau of Watershed Management (WT/3) 101 S. Webster Street PO Box 7921 Madison, WI 53707-7921

Final Report

Agricultural Targeted Runoff Management & Notice of Discharge Grant Programs Form 3400-189A (R 01/20) Page 1 of 2

NOTICE: This document is required under s. 281, 65, Wis. Stats., and chs. NR 153 and 154, W. Adm. Code. A final project report must be submitted as part of the final reimbursement request. Personally identifiable information stained in this form will be used for determining reimbursement eligibility in the Targeted Runoff Management and Notice of Discharge Grant Programs and will not be used for any other purpose.

INSTRUCTIONS: Send the completed, electronic copy of this form and all attachments to the Department of Natural Resources (DNR) Region Nonpoint Source Coordinator. Please read all instructions prior to completion.

region nonpoint Source Coordinator. Flease read all instructions prior to completion.							
Grant Type							
Select Grant Type		•					
Grant Information							
Grantee - Governmental Unit Name		Grant Number					
Project Name							
Project Contact Name	Phone Number		E-mail Address				

Site 1 - Location & Watershed Infor	dditional sites may be added to the project by clicking on the [+Loc] button				
Name of Cost-Share Recipient		Animal Units	Latitude	Longitude	
County	12-Digit HUC	12-Digit Watershed Name			
•	•				
Nearest Receiving Waterbody		Primary Waterbody addressed by project			
Site 1 - BMP & Load Reduction Information		Additional BMPs for this site may be added by clicking on the [+] button			
				, , , , , , , , , , , , , , , , , , , ,	



Status: Ongoing – TRM Module nearing completion, NOD and UNPS to follow

Benefits for Counties:

Collect information for all grants in a single place. Easily incorporate spatial data for all practices.

Benefits for DNR:

Better organization of grants throughout the state.

Spatial database with details of implemented practices

NR 151 Compliance Tracking



Status: Planning Stage

Goal: Track the NR 151 compliance status for individual farms and facilities

Outcomes:

Automatically generate reports and letters Incorporate spatial data Organize and query results

Steps for NR 151 Tracking

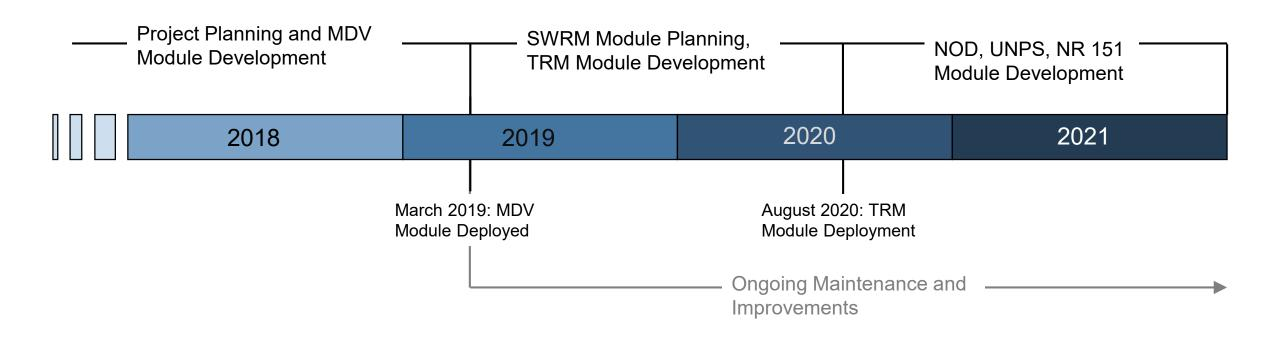
Determine Compliance Status Communicate with Landowners Implement BMPs to Address Non-Compliance Reevaluate Status of Facilities and Croplands Originally not in Compliance Communicate with Landowners

Originally Not in Compliance

Slide #7



BITS Development Timeline



Contact Information

Questions about BITS, Grant Modules, and NR 151:

Eric Hettler, <u>Eric.Hettler@wisconsin.gov</u>

Questions about Multi-Discharger Variance:

Matt Claucherty, <u>Matthew.Claucherty@wisconsin.gov</u>